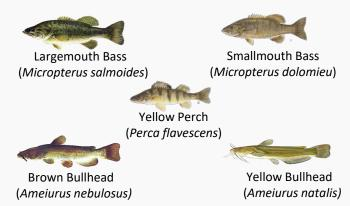
Ongoing Long-Term Monitoring Activities



- Reminder: OU2 remedy is two parts dredging and monitored recovery
- Purpose: Monitor water, fish and sediment to track recovery of the river over time as it relates to project targets and goals
- Overview of long-term monitoring program activities:
 - Water Column (on-going)
 - Routine sampling at Bakers Falls, Rogers Island, TID,
 Schuylerville and Waterford
 - High flow sampling at Waterford and Schuylerville
 - Fish
 - Spring and fall collection scheduled annually
 - Spring collection scheduled for June 2023
 - 300 to 400 fish collected annually
 - Includes limited water and fish from Lower Hudson

Spring Collection:

Sport fish Fillet Samples



Fall Collection:

Whole body pumpkinseed samples Whole body composite forage samples





Spottail Shiner (Notropis hudsonius)



Ongoing Long-Term Monitoring Activities



- Overview of long-term monitoring program activities (cont'd)
 - Sediment
 - Surface sediment sampled in 2021
 - Beryllium 7 (Be-7) sampled in May/June 2022
 - Ongoing data analysis of results
 - Next surface sediment sampling event scheduled for 2026
 - Caps
 - Next survey scheduled 2023



Summary of Surface Sediment Program

- Purpose: Collect surface sediment samples to monitor recovery
- Surface sediments collected September to November 2021
 - Data received on 8/16/2022
 - 745 samples collected (0 2 inches)
 - Next round of sampling 2026 (every five years)
- Summary of Five-Year Review Data Evaluations
 - PCB concentration by river section and river reach
 - Change in PCB concentration between combined 2016

Legend

Dredged Area

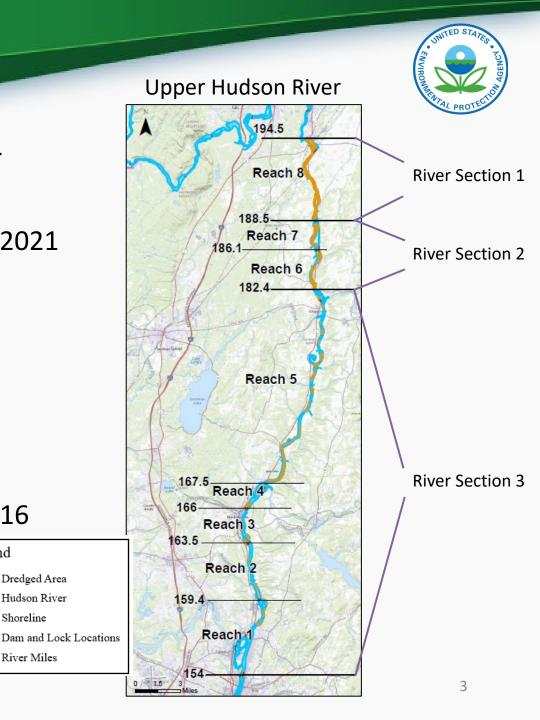
Hudson River

River Miles

(GE)/2017(DEC) and 2021(GE)

Areas of interest review





Summary of Sediment Data Evaluation



- Post-dredging surface sediment PCB concentrations
 - 99% of samples below Record of Decision specified surface sediment remediation criterion
 - Majority of samples contained less than 1 ppm Tri+ PCB
 - River-Wide-Area (RWA) weighted average Tri+ PCB concentrations were 0.97, 1.5 and 0.44 ppm in River Sections 1, 2, and 3, respectively
- Evaluation of change in PCB concentration between 2016/2017 and 2021
 - For River Section 1 and 2, RWA weighted average Tri+ PCB were similar between 2016/2017 and
 2021
 - For River Section 3, RWA weighted average Tri+ PCB decreased between 2016/2017 and 2021
 - Dredged area (backfill) surface sediment has slightly increased as expected
- Review areas of interest
 - Average Tri+ PCB concentrations in the three areas has decreased from 2016/2017 to 2021
 - The size of the three areas has not increased
 - Areas of interest will continue to be monitored as part of surface sediment sampling program



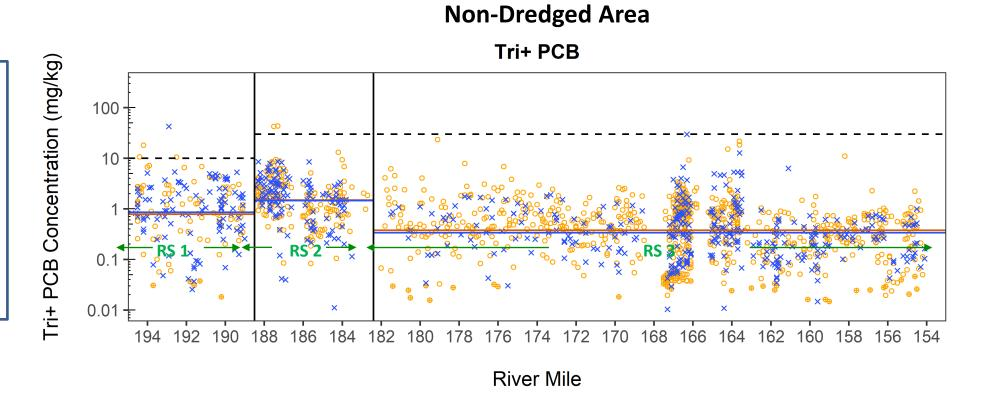
Sediment Data for Non-Dredge Area



Legend

- **o** 2016/2017 Detect
- ⊕ 2016/2017 Non-Detect
- **×** 2021 Detect
- 2016/2017 Geometric Mean
- 2021 Geometric Mean
- ---- Tri+ PCB Dredging Criteria

River Section Bound





Habitat Response Actions



- Response actions occur annually based on needs identified in surveys completed in the previous year
 - New survey approaches include drone and bio-sonics
 - High flows can be challenging
 - Make surveys difficult to conduct
 - Response actions may be less successful
- Response actions are planned for 2023
 - Submerged Aquatic Vegetation
 - Seed buoys
 - Riverine Fringing Wetlands
 - Wave break logs
 - Wild rice seeding
 - Planting
 - Invasive species removal
- Next steps
 - Continued progress toward meeting project requirements
 - Compare data to project benchmark/success criteria





Questions



Contact Information

Gary Klawinski, Project Director klawinski.gary@epa.gov (518) 407-0400

Larisa Romanowski, Public Affairs Specialist romanowski.larisa@epa.gov (518) 407-0400

*Updated web addresses for EPA site webpage and CAG webpage:

http://www.epa.gov/hudsonriverpcbs

https://hudsoncag.wspis.com

